Cork County Council



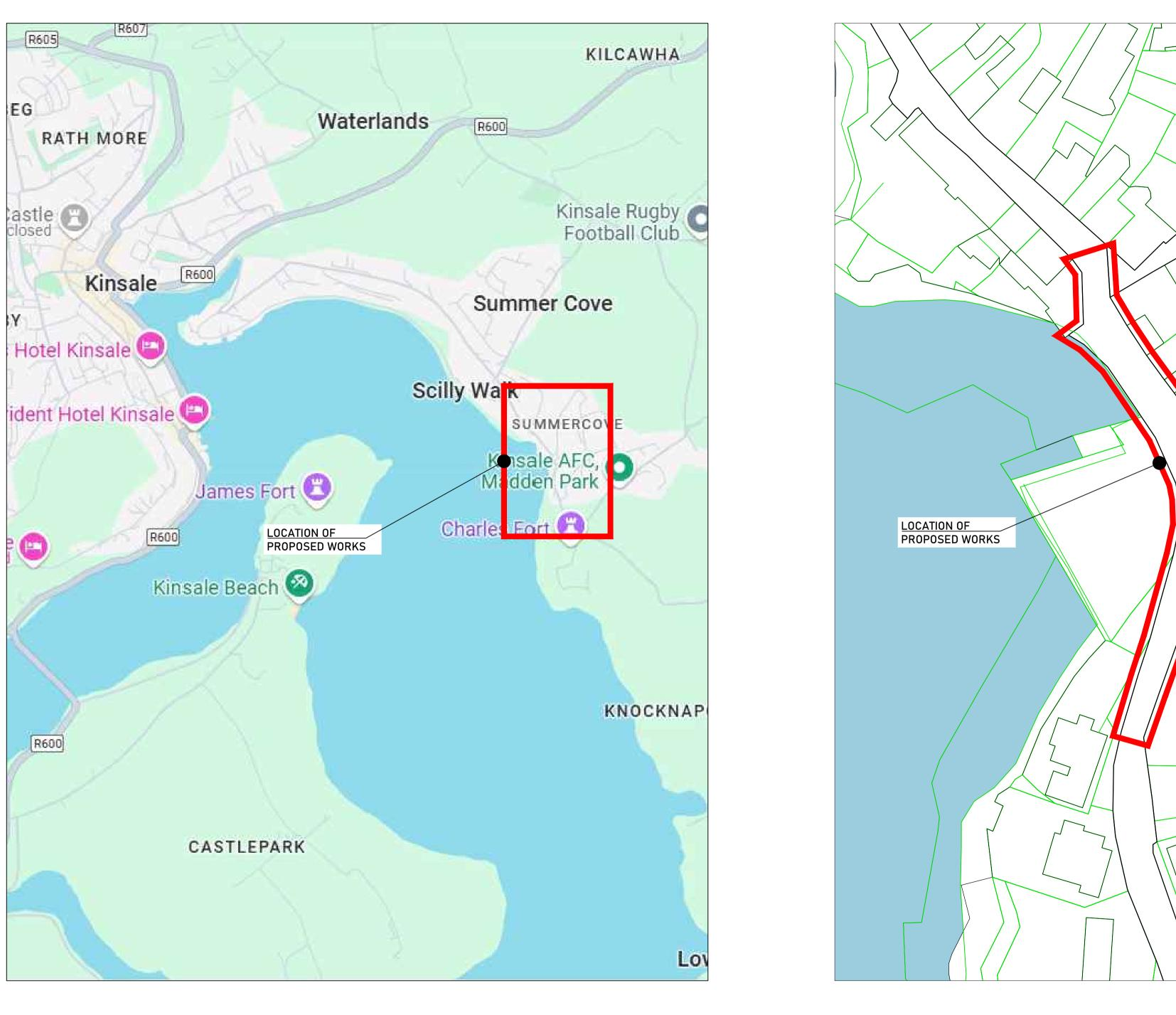
Proposed Traffic Calming Measures Forthill, Kinsale

Section 38 Road Traffic Act 1994

Section 38

ENGINEER FOR THE WORKS

Area Engineer Cork County Council Rathbeg, Kinsale P17 KX39



LOCATION MAP nts

LOCATION PLAN 1:500

1

2,7

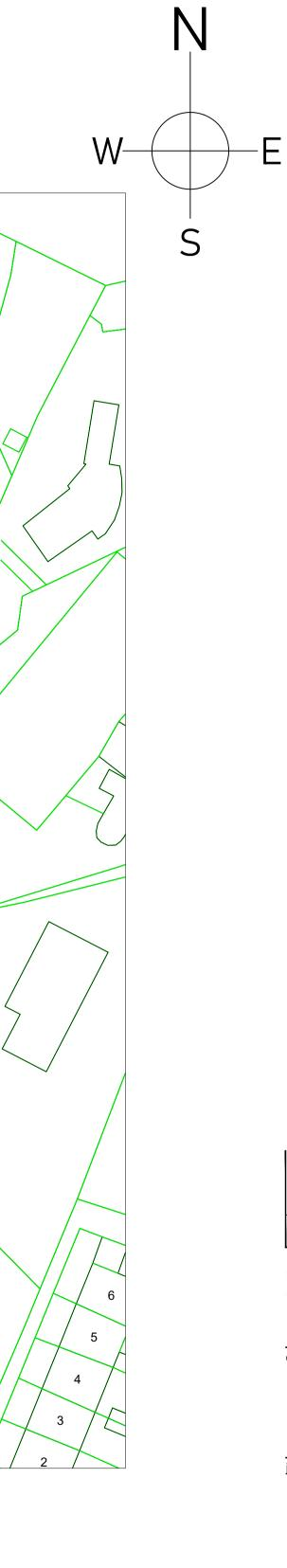
3,8

4,9

5.10

THE BULMAN

© COPYRIGHT THE CONTENTS OF THIS DRAWING MAY NOT BE REPRODUCED IN WHOLE OR IN PART WITHOUT THE WRITTEN PERMISSION OF HEGSONS DESIGN CONSULTANCY LTD.





The Bulman, Summer Cove

job title:

Traffic Calming at The Bulman, Summer Cove

drawing title:

50m

Location Map and Plan

scale:	scale: date:			drawn by:	checked by:
NTS, 1:50	0@A1	May 2	024	MRH	
job numb	job number:		drawing number:		revision:
HD	HDC 1338		101		

20m





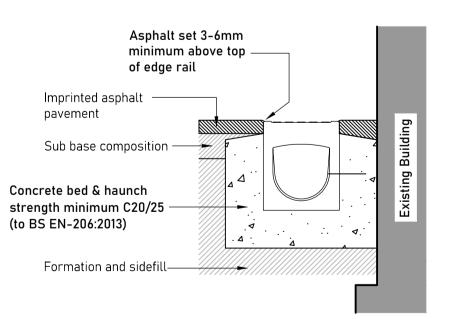
Photograph P001



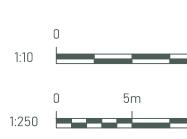
Photograph P002



Photograph P003



INDICATIVE DRAINAGE CHANNEL DETAIL (Monodrain by ACO or similar) 1:10



Drainage channel (Monodrain by ACO or similar) with outfall to existing drainage to be installed to protect building from flooding. The extent of the works and detailed design are subject to being agreed prior to construction, following flooding appraisal and land survey

N

S

© COPYRIGHT THE CONTENTS OF THIS DRAWING MAY NOT BE REPRODUCED IN WHOLE OR IN PART WITHOUT THE WRITTEN PERMISSION OF HEGSONS DESIGN CONSULTANCY LTD.



Photograph P004



Photograph P005



client:

The Bulman, Summer Cove

job title:

Traffic Calming at The Bulman, Summer Cove

drawing title:

Proposed Traffic Calming Scheme

scale:	ale: date:			drawn by:	checked by:
1:250,1:10(@A1	May 20	24	MRH	
job numbe	r:		drawin	g number:	revision:
HDC 1338		102			

	500mm		1m
10	m	20m	25m